

## Responding to flood emergencies at river dykes

Clemens Kiepke











# River Elbe southeast from Hamburg





From 2002 to 2013 4 one hundret year flood events at the river Elbe In the future areas in the Netherlands, Danmark, UK, Germany etc will be in trouble









Measuring the "wave"






Measuring the dyke lines and introducing a kilometre post





## Profiles







#### **General map**



How can data and information be managed better?







#### Digital dyke book

### Application for IOS and Androit



- Cartographic representation of the dyke and surrounding area
  with routing and positioning
- Dyke-ABC
- News and Information
- Daily updates on the water levels
- Coordination of volunteers and helpers.
- Internal area:
  - Logging the appearance of the dyke.
  - Logging the dyke guard.
  - o Information on identifying dyke vulnerabilities.

## App content





deich-app....

- The map shows the dyke within the jurisdiction of the dyke federation etc.
- Offline operation is possible
- Three levels
  - Google Maps
  - Topografic map
  - Own surveys and maps
- Relevant POIs are marked:
  - Sandbag filling stations
  - Dyke conservation areas.
  - Access/crossings, special structures.
  - Dyke guard areas
- Georeferencing of POIs and routing to Points, where helpers are needed.