The scanning project of the AREC archive documents older than 2014

- -Mr **Arben Qerimi** Deputy director of AREC
- -Eleonora Stefanovska State advisor
- -Zorancho Mukanov State advisor
- -Darko Burovski Head of Sector





Our institution

AGENCY FOR REAL ESTATE CADASTRE (AREC)

Address:

Trifun Hadzi Janev 4 1000, Skopje Republic of North Macedonia

Tel. +389 2 3204 800

Fax +389 2 3171 668

www.katastar.gov.mk

Date of Foundation:

28 July, 1947

Supervising Authority:

Government of the Republic of North Macedonia



- Center for REC Skopje
- 7 Regional Sectors for REC
- 29 Local Branch Offices for REC



Our institution

The Agency for Real Estate Cadastre is responsible for managing the Geodetic- Cadastral Information System (GCIS) which contains spatial and descriptive data from:

- the Real Estate Cadastre,
- the basic geodetic works,
- the state borderline,
- the value of properties,
- the topographic maps,
- the spatial units register,
- the graphic register of streets and house numbers and
- the graphic register of construction land.

The work of the Agency is based on the following principles:

- legacy,
- professionalism,
- efficiency,
- transparency.

Geodesy



- IT -



Law





What has been done

• **E-KAT**, Electronic registration system

Centralized management of changes in the process of maintaining the cadastre registration of changes, mortgages, encumbrances

• **ERP**, resource management system

A system that unites AKN's internal business processes through financial and human resources, procurement, management of basic assets and consumables. This system can incorporate all documents related to its purpose.

• **DMS**, document management system

A system that enables the management of incoming and outgoing documents of AKN as well as internal documents for communication with the possibility of managing and storing them.



What has been done

MAKPOS system

https://makpos.katastar.gov.mk/spiderweb/frmIndex.aspx

Macedonian positioning system of permanent GNSS stations for network RTK and PPK positioning

 NIPP, national geoportal https://nipp.katastar.gov.mk/

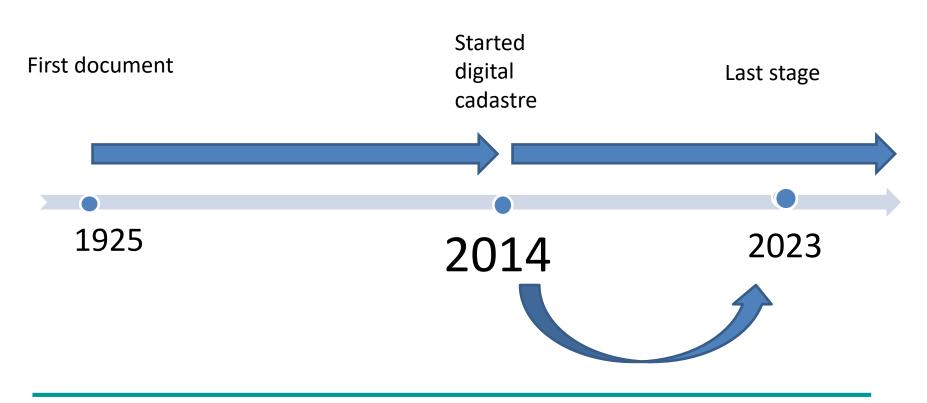
National geoportal, for service for search, review, purchase and download of Macedonian spatial data

 LiDAR Portal <u>https://aknlidarappprod.katastar.gov.mk/infopage.html</u>

 OSSP, distributive system and portal https://ossp.katastar.gov.mk/OSSP

Distribution system and geoportal for dissemination of updated data from the geodetic-cadastral information system.







now

- Inventory

Prepare archives

Types of documents

Counting page/shits

Types of material

Quality of archival documentation

- Project document

Preparations for the project for the archive and scanning


Current state of the archives

IT infrastructure and software

Standards and Guidelines


















near future

Scanning process

- 1 central scanning center for big formats and substandard material
 - 4 regional scanning centers for cadastral maps and sketches
 - 30 local centers for small and simple formats and material

estimation that there are about 100 million pages



near future

E- archive

The digital archive which must have the following

functionalities:

- to guarantee authenticity, integrity and readability over time
- verifying and saving digital signatures
- technology tracking and format switching
- Management of retention periods

advantages:

- Homogenization of document storage and archiving
- Greater efficiency in business operations
- Secure storage of documents
- Elimination of risk



Our goals



protection of historical heritage



THANK YOU FOR YOUR ATTENTION



www.katastar.gov.mk

